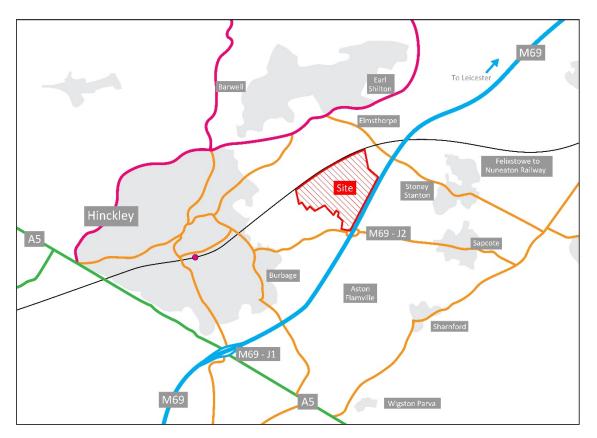


Dear Resident,

8<sup>th</sup> October 2018

#### Hinckley National Rail Freight Interchange | Informal Consultation

db symmetry, an established logistics developer, is bringing forward proposals for the Hinckley National Rail Freight Interchange (HNRFI) at junction 2 of the M69, on land east of Hinckley, in Blaby District in Leicestershire. A strategic rail freight interchange (SRFI) is a large multi-purpose freight interchange and distribution centre linked into both the rail and trunk road systems. SRFIs reduce the cost of moving freight by rail and encourage the transfer of freight from road to rail.



The site is located to the north west of junction 2 of the M69, as per the illustrative location plan below:

- The Felixstowe to Nuneaton railway forms the north-western boundary
- The M69 motorway defines the south-eastern boundary
- Burbage Wood, Aston Firs and Freeholt Wood lie to the south-west
- The village of Elmesthorpe lies beyond the site to the north-east

## dbsymmetry

The proposals will deliver:

- Railway sidings and a rail port on the Nuneaton to Felixstowe railway line to the south west of Elmesthorpe
- A dedicated road access directly from junction 2 of the M69 together with the addition of a new northbound off-slip and a southbound on-slip
- Up to 850,000 square metres of high-bay storage and logistics buildings
- Land for landscape and planting works, ecological mitigation, drainage balancing ponds and footpath, cycleway and bridleway connections

db symmetry is committed to engaging with the local community about the plans. We are at a very early stage of the process and will be undertaking an extensive period of consultation with all relevant parties and the community.

You are invited to attend any of our public exhibition drop-in sessions on the following dates:

- Friday 26<sup>th</sup> October, 2pm-8pm Elmesthorpe Village Hall
- Saturday 27<sup>th</sup> October, 10am-1pm Elmesthorpe Village Hall
- Monday 29<sup>th</sup> October, 3pm-8pm Burbage Millennium Hall
- Wednesday 31<sup>st</sup> October, 2pm-8pm Sapcote Methodist Church
- Friday 2<sup>nd</sup> November, 1pm-7pm Stoney Stanton Village Hall
- Wednesday 7<sup>th</sup> November, 2pm-8pm The George Ward Centre
- Friday 9<sup>th</sup> November, 12pm-6pm St Francis Community Centre
- Saturday 10<sup>th</sup> November, 12pm-6pm St Francis Community Centre

If you are unable to attend but would like further information, please contact us:

- In writing to db symmetry c/o Lexington Communications, Third Floor, Queens House, Queen Street, Manchester M2 5HT;
- By telephoning our Community Information Line on 0844 556 3002 (weekdays, 9.00am 5.30pm);
- By visiting our website at <u>www.hinckleynrfi.co.uk</u>; or
- By emailing our consultation team at <a href="https://www.hinkleynrfi@lexcomm.co.uk">https://www.hinkleynrfi@lexcomm.co.uk</a>

Yours faithfully,

Jonathan Dawes Planning Director, db symmetry



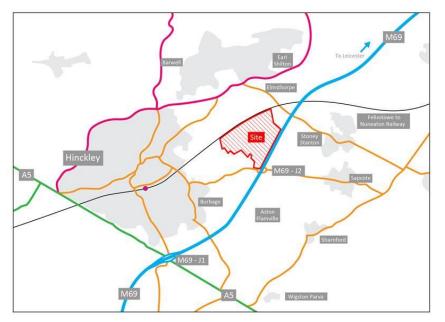
Dear Stakeholder,

1<sup>st</sup> October 2018

#### Hinckley National Rail Freight Interchange | Informal Consultation

db symmetry, an established logistics developer, is bringing forward proposals for the Hinckley National Rail Freight Interchange (HNRFI) at junction 2 of the M69, on land east of Hinckley, in Blaby District in Leicestershire. A strategic rail freight interchange (SRFI) is a large multi-purpose freight interchange and distribution centre linked into both the rail and trunk road systems. SRFIs reduce the cost of moving freight by rail and encourage the transfer of freight from road to rail.

The site is located to the north west of junction 2 of the M69, as per the illustrative location plan below:



- The Felixstowe to Nuneaton railway forms the north-western boundary
- The M69 motorway defines the south-eastern boundary
- Burbage Wood, Aston Firs and Freeholt Wood lie to the south-west
- The village of Elmesthorpe lies beyond the site to the north-east

The proposals will deliver:

- Railway sidings and a rail port on the Nuneaton to Felixstowe railway line to the south west of Elmesthorpe
- A dedicated road access directly from junction 2 of the M69 together with the addition of a new northbound off-slip and a southbound on-slip
- Up to 850,000 square metres of high-bay storage and logistics buildings

# dbsymmetry

• Land for landscape and planting works, ecological mitigation, drainage balancing ponds and footpath, cycleway and bridleway connections

The proposals are aligned with the Government's aspirations within the Industrial Strategy, which sets out the actions needed to address productivity barriers across the Midlands, enabling more jobs, export more goods and services, and grow productivity. The proposal is considered to be aligned with the Midlands Connect Strategy and the draft Growth Plan for Leicester and Leicestershire.

db symmetry is committed to engaging with the local community about the plans. We are at a very early stage of the process and will be undertaking an extensive period of consultation with all relevant parties and the community. As a key stakeholder in the local area we would value your feedback on our proposals.

You are invited to attend any of our public exhibition drop-in sessions on the following dates:

- Friday 26<sup>th</sup> October, 2pm-8pm Elmesthorpe Village Hall
- Saturday 27<sup>th</sup> October, 10am-1pm Elmesthorpe Village Hall
- Monday 29<sup>th</sup> October, 3pm-8pm Burbage Millennium Hall
- Wednesday 31<sup>st</sup> October, 2pm-8pm Sapcote Methodist Church
- Friday 2<sup>nd</sup> November, 1pm-7pm Stoney Stanton Village Hall
- Wednesday 7<sup>th</sup> November, 2pm-8pm The George Ward Centre
- Friday 9<sup>th</sup> November, 12pm-6pm St Francis Community Centre
- Saturday 10<sup>th</sup> November, 12pm-6pm St Francis Community Centre

If you are unable to attend but would like further information, please contact us:

- In writing to db symmetry c/o Lexington Communications, Third Floor, Queens House, Queen Street, Manchester M2 5HT;
- By telephoning our Community Information Line on 0844 556 3002 (weekdays, 9.00am -5.30pm);
- By visiting our website at <u>www.hinckleynrfi.co.uk</u>; or
- By emailing our consultation team at <a href="https://www.hinkleynrfi@lexcomm.co.uk">https://www.hinkleynrfi@lexcomm.co.uk</a>

Yours sincerely,

Jonathan Dawes Planning Director, db symmetry



#### Hinckley Meeting Note

File Reference	Hinckley National Rail Freight Interchange
Author	Peter Frampton - Framptons

Meeting with	Residents of Aston Firs
Meeting date	8 November 2018
Development Team	Harry Sadlier (HS) Development Director, DB Symmetry
Attendees	Peter J Frampton (PJF) – Director, Frampton Town Planning
Non-Development	Jacqui Green (JG)
Team Attendees	
Apologies	
Location	Aston Firs Gypsy and Traveller site, Smithy Lane, Burbage

Meeting Purpose	The meeting was arranged through
Miceting ruipose	

Summary of Key	
Discussions	<ol> <li>JG explained that she is responsible for the LCC G&amp;T Park which provides homes for 20 families who are settled. JG explained her knowledge of the adjoining developments which comprise.</li> <li>Woodfield Stables operated by Percy Taylor, a member of G&amp;T community.</li> </ol>
	<ul> <li>Caravan and Castle Storage site operated by Mr and Mrs Winter, members of the G&amp;T community</li> </ul>
	<ul> <li>Castlewood -operated as a static homes site by residents who are not members of the G&amp;T community</li> </ul>
	<ul> <li>Acorn Cottages operated by Mr Docherty a member of the G&amp;T community</li> </ul>
	<ul> <li>Rosevale now sold to Continental Homes and operated as static site, some members of the G&amp;T community resident on site, but generally it is a place where residents are dependent upon housing benefits.</li> </ul>
	<ol><li>JR explained that there were some outstanding planning enforcement issues on the sites other than Aston Firs.</li></ol>
	3. JG explained that up to 50% of her residents would not be able to read the letter issued by dbs- and it may be appropriate for dbs to hold an 'open air' meeting at Aston Firs so that all who wished to hear about the proposal may attend. JG stated that in her opinion it was unlikely that particular members of the community would 'step forward' to represent the park community.
	4. JG explained that there was a fear from some members of the park that the scheme involved the loss of the site to redevelopment. JG has reassured those who she had spoken to that this was not the

# dbsymmetry

<ul> <li>case as evident from the illustrative plans. JG anticipated that the community would not seek to oppose the development in principle as the community accepted that change was inevitable, but would reasonably be concerned as to the impact of the development upon their daily lives in terms of traffic, associated noise and air quality.</li> <li>5. PF explained that all these issues are under assessment and by the plane.</li> </ul>
time of the formal consultation stage (Spring 2019), the position of dbs would be clear and where appropriate mitigation would be identified.
6. HS explained the corporate approach taken by dbs to provide a community benefit fund recognising that the host community for major strategic scale projects may consider they experience all the impacts yet few benefits. HS explained the sort of projects which might benefit from these resources.
7. JG explained that there are few amenities on the Park and residents are concerned regarding the physical condition of the roadway and the area of woodland between the roadway and Hinckley Road. JG believed that this area of land could be enhanced with fencing to prevent fly tipping by persons unconnected to the park sites, and formed into an amenity area for residents. HS replied that this was precisely the sort of project which the Fund is envisaged for. HS explained that there would need to be a responsible management regime in place.
8. PF provided JG with a copy of the exhibition slides and a copy of the Community Explanation Document. JG anticipated that residents of the Park would be likely to attend the exhibition in Burbage or Sapcote as these places provide other facilities to the community.
9. JG stated that she was willing to liaise with residents on the adjoining park developments as she is well known amongst the community.
[Subsequent to the meeting PF attended Aston Firs with JG to meet two resident families. Unfortunately JG was taken seriously ill at one of the homes. In the circumstances it will not be possible to agree these notes with JG]

#### **HINCKLEY TIMES**

### **Business**

#### **Public Notices**

Hinckley & Bosworth Borough Council Town & Country Planning (Development Management Procedure) (England) Order 2010 Planning (Listed Buildings and Conservation Areas) Act 1990 Notice is given that the following planning applications have been made:-18/00801/FUL : World Basics Capital Ltd 16 Station Road Hinckley Change of use of existing offices (Use Class B1) to form a house in multiple occupation (Use Class Sui Generis) Which is within a Conservation Area 18/00991/0UT : Mr & Mrs Barrs Land North Of Fair View High Tor East Earl Shilton Erection of 1 dwelling (outline - all matters reserved) Which may not accord with the provisions of the Development Plan 18/00759/LBC : Mr Mack Puttnam 3 Main Street Market Bosworth Internal alterations to building Which is within a Conservation Area 18/00758/FUL : Mr Mack Puttnam 3 Main Street Market Bosworth Change of use from residential to bed & breakfast accommodation (Use Class C1) Which is within a Conservation Area 18/00937/FUL : Steve Sinner Tattoos 5 Stockwell Head Hinckley Current property is registered hairdressers, upstairs to change use to tattoo studio, downstairs will remain

#### Which is within a Conservation Area

These applications can be inspected and comments made either online at <u>www.hinckley-bosworth.gov.uk</u> or at the Council Offices during normal office hours for 21 days (plus any Public Holidays) following the publication of this notice. Comments can also be made in writing quoting the relevant reference number. If making a representation about a householder application and an appeal is lodged your comments will automatically be submitted to the Secretary of State. There will be no further opportunity to make further representations. NICOLA SMITH INTERIM HEAD OF PLANNING

The Hinckley Hub, Rugby Road, Hinckley LE10 OFR

#### Planning Act 2008

db symmetry is bringing forward proposals for the Hinckley National Rail Freight Interchange (HNRFI) at junction 2 of the M69. The scheme is considered to be a Nationally Significant Infrastructure Project (NSIP) and includes alterations to Junction 2 of the M69 to provide all-ways movement. A NSIP is a development proposal of a particular type and scale which is determined by the Government at a national level. A Development Consent Order is the statutory process for obtaining planning permission for NSIPs.

PUBLIC NOTICE

db symmetry is preparing an application for a Development Consent Order to construct the HNRFI on land to the north-east of Hinckley, south of Elmesthorpe between the Felixstowe to Nuneaton railway, west of the M69 in Blaby District. The proposals include:

· Railway sidings and a rail port.

- A dedicated road access directly from junction 2 of the M69 together with the addition of a new northbound off-slip and a southbound on-slip.
- Up to 850,000 square metres of high-bay storage and logistics buildings.
- Land for landscape and planting works, ecological mitigation, drainage balancing ponds and footpath, cycleway and bridleway connections.

db symmetry is hosting informal public exhibitions of these proposals at the following locations:

Friday 26th October, 2pm-8pm - Elmesthorpe Village Hall, Wilkinson Lane, Elmesthorpe, Leicester LE9 7SF

Saturday 27th October, 10am-1pm - Elmesthorpe Village Hall, Wilkinson Lane, Elmesthorpe, Leicester LE9 7SP

Monday 29th October, 3pm-8pm - Burbage Millennium Hall, Britannia Rd, Burbage, Hinckley LE10 2HF

Wednesday 31st October, 2pm-8pm - Sapcote Methodist Church, 39 Leicester Road, Sapcote, Leicester LE9 4JE

Friday 2nd November, 1pm-7pm - Stoney Stanton Village Hall, New Road, Stoney Stanton, Leicestershire, LE9 4LQ Wednesday 7th November, 2pm-8pm - The George Ward Centre, Church Lane, Barwell LE9 8DG

Friday 9th November, 12pm-6pm - St Francis Community Centre, Tudor Rd, Hinckley, Leicestershire, LE10 0EQ

Saturday 10th November, 12pm-6pm - St Francis Community Centre, Tudor Rd, Hinckley, Leicestershire, LE10 OEQ

A second consultation exercise is expected to be undertaken during Spring 2019.

Members of the public are invited to attend the exhibition at any of these dates.

More information on the project can be sourced from the following website http://www.hinckleynrfi.co.uk/

P.J. Frampton Framptons Town Planning Ltd www.framptons-planning.com 8th October 2018





#### ROAD TRAFFIC REGULATION ACT 1984 - SECTION 23 ZEBRA CROSSING, BOROUGH OF HINCKLEY AND BOSWORTH

The Leicestershire County Council proposes to establish a Zebra Crossing in accordance with Section 23 of the Road Traffic Regulation Act 1984, at the location specified below Lancaster Road, Hinckley - One Zebra Crossing from a point between 24 metres and 39 metres from

the junction with Station Road (outside property number 2 Lancaster Road) A copy of the proposals, together with a plan and an explanatory statement giving the Council's reasons for proposing to make the changes may also be inspected during normal office hours at my offices, Room 200A, County Hall, Glenfield, Leicester LE3 8RA, at the offices of Hinckley and Bosworth Borough Council, The Hub, Rugby Road, Hinckley, Leicestershire LE10 OFR

Documents can also be viewed online at https://www.leicestershire.gov.uk/roads-and-travel/ cars-and-parking/traffic-management-consultations If you wish to object to these proposals you should send the grounds for your objection in writing to

the undersigned guoting reference JM/HTWMT/3930 by no later than Wednesday 31st October 2018. Alternatively you can submit your objection via email to jane.x.moore@leics.gov.uk If you require alternative formats of this advertisement for example larger print in a minimum of

12 point type size, Braille or fax transmission, please telephone Leicester (0116) 305 6752. Dated: 10th October 2018 LAUREN HASLAM, Director of Law and Governance, Leicestershire County Council, County Hall,

Glenfield, Leicester LE3 8RA

# **"I WANTED TO HELP OUR INDUSTRY**, **SO I VOLUNTEER** FOR NEWSTRAID

LEICESTERSHIRE COUNTY COUNCIL

LANCASTER ROAD, HINCKLEY

OCTOBER 10, 2018

53





Property

**Property Wanted** 



Sold **£40** 

FREE for any item under

£100, higher priced items just £10 when booked

online. Excludes pets,

motors and trade.

marketPLACE

bookanad.com

market AC buysellmidlands.co.uk

### We're here to help our industry. NewstrAid 0800 917 8616 newstraid.org.uk OLD BEA



Switch on to Free selling

11

BuySell a buysellmidlands.co.uk FREE under £100 when booked online only, Excludes Trade, Wanted, Pets, Property and Mo 8th October 2018 214 The recycled paper content of **UK newspapers** in 2016 was 62.8%

P.J. Frampton

Framptons Town Planning Ltd

www.framptons-planning.com





GET UP TO £30,000

H ADVANCE

### **Business**

#### **Public Notices**

**CITY OF LEICESTER** LEICESTER CITY COUNCIL THE ROAD TRAFFIC REGULATION ACT 1984 -SECTION 14(1) AS AMENDED BY THE ROAD TRAFFIC REGULATION (TEMPORARY

**RESTRICTIONS) ACT 1991** THE LEICESTER (MARYDENE DRIVE) (TEMPORARY)

#### TRAFFIC REGULATION ORDER 2018

NOTICE IS HEREBY GIVEN that the Leicester City Council intends, not less than seven days from the date of this Notice, to make an Order under Section 14(1) of the Road Traffic Regulation Act 1984, the effect of which will be, for the following anticipated period of time to:-

Prohibit the movement of all vehicles in an eastbound direction on Marydene Drive between its junction with Spencefield Lane and a point 70 metres east of that junction from 8:00 am on Saturday 20th October 2018 until 4:00 pm on Sunday 28th October 2018

Diversion Route: Spencefield Lane, Downing Drive, Thurnview Road

Prohibit right turn movement on Marydene Drive at its junction with Spencefield Lane from 8:00 am on Saturday 20th October 2018 until 4:00 pm on Sunday 28th October 2018

Diversion Route: Spencefield Lane, and reverse

This Order is considered necessary due to utility repair works taking place and to prevent the likelihood of danger to the public

The Order will come into effect on the 20th October 2018 and will continue in force for up to 18 months, or until the works are completed, whichever is the earlier

Emergency access will be maintained at all times

Any queries regarding the scheme should be made to Adam Billingham (A-Star Traffic) on telephone number 0121 783 6646.

Dated this 10th October 2018.

Andrew L Smith Director of Planning,

**Development and Transportation** Leicester City Council

City Hall **115 Charles Street** Leicester, LE1 1FZ

Have your say on our other proposals at: Leicester www.leicester.gov.uk/trafficregulationorders City Council

LEICESTER CITY COUNCIL THE LEICESTER TRAFFIC REGULATION ORDER (BUS LANE AND BUS GATE) ORDER 2018 (VAUGHAN WAY) AMENDMENT ORDER (NO.2)

NOTICE IS HEREBY GIVEN that The Leicester City Council has made an Order under Sections 1 and 2 of the Road Traffic Regulation Act 1984. The effect of this Order will be to introduce restrictions in the locations below, by way of amendment to the Leicester Traffic Regulation (Bus Lane and Bus Gate) Order 2018, together with the revocations as set out below

#### Vaughan Way, the West side

- East bound carriageway
- 1. Consolidate an existing length of 24 hour bus lane, the offside lane from a point 129 metres south west of its junction with Causeway Lane to its junction with Causeway Lane into the 2018 bus lane and bus gate Order.
- Revoke Leicester Traffic Regulation (Bus Lane) 2. (Vaughan Way, St Nicholas Place and St Nicholas Circle) Order 2008.

A COPY of the Order, the relevant plan, the Council's statement of reasons for proposing to make the Order and extract copies of the Order being amended may be seen at Leicester City Council, Customer Services, 91 Granby Street, Leicester, LE1 6FB between the hours of 8.30am and 5.00p.m on Mondays, Tuesdays and Thursdays, between 9.30 am and 6pm on Wednesdays and between 8.30am to 4.30 on Fridays.

If you wish to question the validity of the Order or of any provisions contained in it on the grounds that it is not within the powers conferred by the Road Traffic Regulation Act 1984, or on the grounds that any requirement of that Act, or of any instrument made under it has not been complied with in relation to the Order, you may, within six weeks from the 9 January 2017 apply to the High Court for this nurpose

#### **PUBLIC NOTICE**

Planning Act 2008

db symmetry is bringing forward proposals for the Hinckley National Rail Freight Interchange (HNRFI) at junction 2 of the M69. The scheme is considered to be a Nationally Significant Infrastructure Project (NSIP) and includes alterations to Junction 2 of the M69 to provide all-ways movement. A NSIP is a development, proposal of a particular type and scale which is determined by the Government at a national level. A Development Consent Order is the statutory process for obtaining planning permission for NSIPs.

db symmetry is preparing an application for a Development Consent Order to construct the HNRE on land to the north-east of Hinckley, south of Elmesthorpe between the Felixstowe to Nuneaton railway, west of the M69 in Blaby District.

The proposals include:

Railway sidings and a rail port. A dedicated road access directly from junction 2 of the M69 together with the addition of a new northbound off-slip and

- a southbound on-slip. Up to 850,000 square metres of high-bay storage and
- logistics buildings. Land for landscape and planting works, ecological mitigation,

drainage balancing ponds and footpath, cycleway and bridleway connections.

db symmetry is hosting informal public exhibitions of these proposals at the following locations:

Friday 26th October, 2pm-8pm - Elmesthorpe Village Hall, Wilkinson

Finday 20th October, 2pm-8pm - Eimesthorpe Village Hall, Wilkinson Lane, Eimesthorpe, Leicester LE9 7SP Saturday 27th October, 10am-1pm - Eimesthorpe Village Hall, Wilkinson Lane, Eimesthorpe, Leicester LE9 7SP Monday 29th October, 3pm-8pm - Burbage Millennium Hall, Britannia. Rd, Burbage, Hinckley LE10 2HF Wednesday 31st October, 2pm-8pm - Sapcote Methodist Church, 39 Leicester Road, Sapcote, Leicester LE9 4JE Friday 2nd November 10am-70m - Stoney Stanton Village Hall, New

Friday 2nd November, 1pm-7pm - Stoney Stanton Village Hall, New Road, Stoney Stanton, Leicestershire LE9 4LQ Wednesday 7th November, 2pm-8pm - The George Ward Centre, Church Lane, Barwell LE9 8DG

Cristian Lane, Barweit LE9 80G Friday 9th November, 12pm-6pm - St Francis Community Centre, Tudor Rd, Hinckley, Leicestershire, LE10 0EQ Saturday 10th November, 12pm-6pm - St Francis Community Centre, Tudor Rd, Hinckley, Leicestershire, LE10 0EQ

A second consultation exercise is expected to be undertaken during Spring 2019.

Members of the public are invited to attend the exhibition at any of these dates.

More information on the project can be sourced from the following website <a href="http://www.hinckleynrfi.co.uk/">http://www.hinckleynrfi.co.uk/</a>

P.J. Frampton, Framptons Town Planning Ltd www.framptons-planning.com 10th October 2018

#### Hinckley & Bosworth Borough Council

Town & Country Planning (Development Management Procedure) (England) Order 2010 Planning (Listed Buildings and Conservation Areas) Act 1990

Notice is given that the following planning application has been made:-18/00915/FUL : C/O Agent

15 Ratby Road Groby

Change of use from retail shop (A1) to referral veterinary clinic (D1)

Which may not accord with the provisions of the Development Plan

Which is within a Conservation Area

This application can be inspected and comments made either online at <u>www.hinckley-bosworth.gov.uk</u> or at the Council Offices during normal office hours for 21 days (plus any Public Holidays) following the publication of this notice. Comments can also be made in writing quoting the relevant reference number. If making a representation about a householder application and an appeal is lodged your comments will automatically be submitted to the Secretary of State. There will be no further opportunity to make further representations.


GENE MARGARET VALLETA RUSSELL Deceased Pursuant to the Truttee Act 1925 anyone twing a clim against or an interest in the Etatte of the deceased, iate of 55 Haringworth Road, Goodwood Estate, Leicetter, LE5 6TL, who died on 05/02/2018, must send written particulars to the address below by 11/12/2018, after which date the Estate will be distributed having regard only to claims and interests notified.

FREE

NICOLA SMITH INTERIM HEAD OF PLANNING The Hinckley Hub, Rugby Road, Hinckley LE10 0FR

**TOWN AND COUNTRY PLANNING** (DMP) ORDER 2015 Notice is hereby given that Severn Trent Water Ltd is applying for planning ion for Installation of 1no. GRP Kiosk (Building) at

Hugh James Solicitors Two Central Square, Central Square, Cardiff, CF10 1F5 Ref: RUS00329/00001 Fleckney Sewage Treatmen Works, Kibworth Road, Nea Wistow, Leicestershire, LEB 0RG. The application may be inspected at: https:// eicestershire.planningregister.co.uk Comm quoting reference (2018/ CM/0181/LCC) should



quoting the application number 18/01749/FUL - SNCA - Erection of single storey rear extension and garage conversion. Dove Cottage, Mill Street, Packington, Ashby De La Zouch.

18/01630/FUL - SNSLB - Proposed erection of first floor extension and a detached outbuilding (Resubmission of application reference 17/00959/ FUL), Southwood Farm, Callans Lane, Heath End, Ashby De La Zouch.

18/00566/ADC - SNCA - Retention of externally illuminated fascia signs. 35 High Street, Ibstock, Coalville, Leicestershire.

J. Arnold, Strategic Director Of Place, Council Offices, Coalville, Leicestershire LE67 3FJ. SUPER

SIZE Your old junk

### Services

#### **Building Plans**

### ARCHITECTURAL DESIGN

North West Leicestershire

TOWN AND COUNTRY PLANNING

(DEVELOPMENT MANAGEMENT

PROCEDURE) (ENGLAND) ORDER 2015 - NOTICE UNDER ARTICLE 15

North West Leicestershire District

Council (as Local Planning Authority) is considering applications for

planning permission, details of which

may be inspected via www.nwleics.

gov.uk or at the Council Offices Coalville. Any person wishing to

them in writing within 21 days of the

date of this newspaper or as stated

on the notice below, to Planning &

Development Team Manager, NWLDC,

Council Offices, Coalville LE67 3FJ, quoting the application number.

18/01709/FULM - The proposed

development is a Major

Development - Erection of extension

to vehicle decal and conversion

building. Bott, 9 Tournament Way,

18/00912/REM - The proposed

development would affect a

public right of way - Erection of

4 no. dwellings and associated infrastructure. Reserved matters of

scale, appearance and landscaping

to outline planning permission

18/01171/VCU. 87 School Street,

18/01764/FULM - The propos

development is a Major

development including the erection

of four buildings for Use Class B2/

B8 purposes. Land At Bardon Road,

PLANNING (LISTED BUILDINGS AND

CONSERVATION AREAS)

ACT 1990 & REGULATIONS 1990 ARTICLES 67 & 73 AND REGULATION 5

North West Leicestershire District

Council (as Local Planning Authority)

is considering applications for works

to a Listed Building, or would affect

the setting of a Listed Building, or

the character of a Conservation

- Employment

Oakthorpe, Swadlincote, Derby.

Development

Coalville, Leicestershire

Ashby De La Zouch, Leicestershire

make representation should

**BUILDING PLANS** Planning Applications cal Authority Submissions Local A Pre-application Design Work All Cad Drawings Supplied Location Maps Over 30 yrs Exp.

#### **Smart Spaces** 01509 434022 07944180509

Plumbing & Heating

**CITY BOILERS** BOILER BREAKDOWNS & REPAIRS COMBI BOILER SPECIALISTS BOILER REPLACEMENTS NEW SYSTEM INSTALLATIONS SYSTEM UPGRADES UNDERFLOOR HEATING FREE QUOTATIONS AND ADVICE TEL 01162693398 MOB 07891931562 mail:- cityboilers@live.co.ul **ALL WORK GUARANTEED** 

WORCESTER 10.00

Gas Sate reg No 06326, Specialists in Low Cost anting, Boller upgrade & rvising. Landlord Safet

Cort.

#### **PLUMBING &** HEATING

 Fast & friendly service Registered
 No Job too small Cheap rates · OAP discount Call Mr. Driver anytime on

0116 2713334 / 07773 514619 Sewing Machine Repairs

DOMESTIC SEWING MACHINE SERVICE

39.95 ONLY

P K Sewing Machines 415 St Saviours Road, LE5 4HH 0116 2736552

Storage & Removals **B & M REMOVALS** 2 reliable helpful men, house or office moves Single items. Same day service, Good prices. **OAP discount: Local or** National. Luton Van, Tail Lift (Pianos) 7 day service. enquiries@



Wigston Blinds

@leicslive

This Order will come into force on the 17th October 2018. Any queries regarding the scheme should be made to Steve Warwick on (0116) 454 2835 Dated this. 10th October 2018. Andrew L Smith Director Planning, Transportation and Economic Development Leicester City Council. City Hall, 115 Charles Street Leicester City Council Leicester, LE1 1FZ

124

eria.

be received within 14 days either via the County Council's website, by email to planningcontrol@ leics.gov.uk or in writing to Leicestershire County Council (Planning, Historic & Natural Environment) Chief Executive's Department, County Hall, Glenfield, Leiceste LE3 8RA. Comments will e made available for public inspection. Dated: 10th October 2018. Director of Law & Governance, Chief Executive's Department.



#### 50 LEICESTER MERCURY, WEDNESDAY, OCTOBER 17, 2018

### Business

#### **Public Notices**

#### **CITY OF LEICESTER** LEICESTER CITY COUNCIL THE ROAD TRAFFIC REGULATION ACT 1984 -SECTION 14(1) AS AMENDED BY THE ROAD TRAFFIC REGULATION (TEMPORARY RESTRICTIONS) ACT 1991

### THE LEICESTER (ALL SAINTS ROAD) (TEMPORARY) TRAFFIC REGULATION ORDER 2018

NOTICE IS HEREBY GIVEN that the Leicester City Council intends, not less than seven days from the date of this Notice, to make an Order under Section 14(1) of the Road Traffic Regulation Act 1984, the effect of which will be, for the following anticipated period of time to:-

Prohibit access to all users on All Saints Road between its junctions with Great Central Street and Jarvis Street from 12:00 am on Monday 29th October 2018 until 11:59 pm on Sunday 30th December 2018

#### **Diversion Boutes**

Westbound; Great Central Street, Soar Lane, Jarvis Street Eastbound; All Saints Road, Bath Lane, St Augustine Road, St Nicholas Circle, Vaughan Way, Highcross Street, All Saints Open

Introduce one-way restriction in a westbound/southbound direction on All Saints Road between its junctions with Jarvis Street and Bath Lane from 12:00 am on Monday 29th October 2018 until 11:59 pm on Sunday 30th December 2018

Introduce one-way restriction in a southbound direction on Bath Lane between its junctions with All Saints Road and Welles Street from 12:00 am on Monday 29th October 2018 until 11:59 pm on Sunday 30th December 2018

Prohibit waiting at any time from 12:00 am on Monday 29th October 2018 until 11:59 pm on Sunday 30th December 2018 on the following streets and extents; All Saints Road (north side): Between 42 metres and

64 metres southwest of its junction with Jarvis Street All Saints Road (west side): Between 6 metres and

28 metres north of its junction of Alexander Street

All Saints Road (east side): Between 10 metres and 44 metres south of its junction with Alexander Street Bath Lane (west side): Between 20 metres and 40 metres

north of its junction with Welles Street

This Order is considered necessary due to railway bridge maintenance taking place and to prevent the likelihood of danger to the public

The Order will come into effect on the 29th October 2018 and will continue in force for up to 18 months, or until the works are completed, whichever is the earlier. This order will run in conjunction with the existing temporary Traffic Regulation Order on All Saints Road.

Emergency access will be maintained at all times. Any queries regarding the scheme should be made to Steve Warwick (Leicester City Council) on telephone number 0783 410 7178.

Dated this 17th October 2018. Andrew L Smith Director of Planning, Development and Transportation Leicester City Council City Hall, 115 Charles Street Leicester, LE1 1FZ

Have your say on our other proposals at: www.leicester.gov.uk/trafficregulationorders

#### Department for Transport

**TOWN AND COUNTRY PLANNING ACT 1990** 

The Secretary of State gives notice of the proposal to make an Order under section 247 of the above Act to authorise the stopping up of an irregular shaped area of highway as lies off Leicester Road adjoining the northern boundary

CITY OF LEICESTER LEICESTER CITY COUNCIL THE ROAD TRAFFIC REGULATION ACT 1984 -SECTION 14(1) AS AMENDED BY THE ROAD TRAFFIC REGULATION (TEMPORARY

**RESTRICTIONS) ACT 1991** THE LEICESTER (RAVENSBRIDGE DRIVE

### FULL CLOSURE ) (TEMPORARY) TRAFFIC REGULATION ORDER 2018

NOTICE IS HEREBY GIVEN that the Leicester City Council has made an Order under Section 14(1) of the Road Traffic Regulation Act 1984, the effect of which will be, for the following anticipated period of time to:-

Prohibit the movement of all vehicles and prohibit waiting and loading on Ravensbridge Drive between its junctions with St Margaret's Way and Abbey Gate from 12:01 am on Monday 22nd October 2018 until 11:59 pm on Friday 7th December 2018

Diversion Route: St Margaret's Way, Blackbird Road

Introduce one-way restriction in a northbound direction on Abbey Gate between a point 30 metres south of its junction with Ravensbridge Drive and its junction with Ravensbridge Drive from 12:01 am on Monday 22nd October 2018 until 11:59 pm on Friday 7th December 2018

Introduce one-way restriction in a northbound direction on Ravensbridge Drive between its junctions with Abbey Gate and Blackbird Road from 12:01 am on Monday 22nd October 2018 until 11:59 pm on Friday 7th December 2018

Diversion Route: Ravensbridge Drive, Blackbird Road, St Margarets Way

This Order is considered necessary due to highway works taking place and to prevent the likelihood of danger to the public

The Order will come into effect on the 22nd October 2018 and will continue in force for up to 18 months, or until the works are completed, whichever is the earlier. This order will supersede the existing temporary order on the affected streets for its duration.

Emergency access will be maintained at all times.

Any queries regarding the scheme should be made Harold Shaw (Tarmac Ltd) on telephone number 0748 402 9694.

Dated this 17th October 2018.

Andrew L Smith

Director of Planning, Development and Transportation Leicester City Council

City Hall **115 Charles Street** 

Road, Leicester LE4 0HU is applying for a license to use M N Commercials LTD

as an operating centre for 2 Goods Vehicles

Owners or occupiers of

land (including buildings)

Harehills Lane, Leeds LS9 6NF stating their reasons, within 21 days of this notice.

Representors must at the same time send a copy of their representations to the applicant at the address given at the top of this notice. A Guide

to making representations is available from the Traffic

HARRY BROAD

(Deceased) Pursuant to the Trustee Act 1925 any persons having a claim against or an interest in the Estate of the aforementioned deceased, late of 23 Overseal Road Leicester LE3

Commissioner's Office.

and 0 Trailers

O

Leicester City Counci

eicester LE1 1FZ Have your say on our other proposals at:

Leicester City Council www.leicester.gov.uk/trafficregulationorders

GOODS VEHICLE **OPERATOR'S** LICENCE Mr Sukhvir Singh trading as HRGA LTD of 17 Dersinghan

LOCAL GOVERNMENT (MISCELLANEOUS PROVISIONS) ACT 1982 APPLICATION FOR THE RENEWAL OF A SEX ESTABLISHMENT LICENCE Notice is given that Darker Enterprises Limited applied to Leicester City Council on the 16th day of October 2018 for a licence to use premises at 116 Granby Street, Leicester, LEI 1DL as a Sex Shop. OBJECTIONS: If you wish to object to this application please make your objection in writing to the Licensing Authority Office, Leicester City Council. York House, 91 Granby Street, Leicester, LEI 6FB. This must be received no later than 28 days from the date of this Notice and must state the general grounds of their objection. The Licester City Council will not reveal the names of objectors without their consent. Dated this 16th day of October 2018

205

CITY OF LEICESTER LEICESTER CITY COUNCIL THE ROAD TRAFFIC REGULATION ACT 1984 -SECTION 14(1) AS AMENDED BY THE ROAD TRAFFIC REGULATION (TEMPORARY RESTRICTIONS) ACT 1991

THE LEICESTER ( MARYDENE DRIVE ) (TEMPORARY) **TRAFFIC REGULATION ORDER 2018** 

NOTICE IS HEREBY GIVEN that the Leicester City Council has made an Order under Section 14(1) of the Road Traffic Regulation Act 1984, the effect of which will be, for the following anticipated period of time to:-

Prohibit the movement of all vehicles in an eastbound direction on Marydene Drive between its junction with Spencefield Lane and a point 70 metres east of that junction from 8:00 am on Saturday 20th October 2018 until 4:00 pm on Sunday 28th October 2018

Diversion Route: Spencefield Lane, Downing Drive Thurnview Road

Prohibit right turn movement on Marydene Drive at its junction with Spencefield Lane from 8:00 am on Saturday 20th October 2018 until 4:00 pm on Sunday 28th October 2018

Diversion Route: Spencefield Lane, and reverse

This Order is considered necessary due to utility repair works taking place and to prevent the likelihood of danger to the public.

The Order will come into effect on the 20th October 2018 and will continue in force for up to 18 months, or until the works are completed, whichever is the earlier.

Emergency access will be maintained at all times.

Any queries regarding the scheme should be made to Adam Billingham (A-Star Traffic) on telephone number 0121 783 6646.

Dated this 17th October 2018.

Andrew L Smith Director of Planning, **Development and Transportation** Leicester City Council City Hall 115 Charles Street

Leicester, LE1 1FZ Have your say on our other proposals at: www.leicester.gov.uk/trafficregulationorders

LEICESTER CITY COUNCIL THE LEICESTER (CONSOLIDATION) TRAFFIC REGULATION ORDER 200 (AMENDMENT) School Run Parking TRD (No.) **ORDER 2018** 

Os

Leicester Ciry Council

NOTICE IS HEREBY GIVEN that The Leicester City Council proposes to make an Order under Sections 1, 2, 32, 35, 45, 46, 46A, 47, 48, 49, 51, 53 and 63A of the Road Traffic Regulation Act 1984. The effect of this Order will be to consolidate existing waiting, loading and manoeuvre restrictions already in force on the street listed below, by way of amender to the Leicester (Consolidation) Traffic Regulation of der 2006 together with the changes as set out below:

1. Proposed introduction of no waiting at any tinne and no loading at any time on parts of Nichols Street

2. Proposed introduction of no waiting at any time on parts of Checketts Road, Clarke Street, Stoneygate Road, Overdale Road, Northfold Road, Ashclos e Avenue, Carisbrooke Road, Stockwell Road, Chanc e Road, Glebelands Road, Darlington Road, Wylat, Sandhills Issue Class, Hurlson Class, Blackett Avenue, Sandhills

**CITY OF LEICESTER** LEICESTER CITY COUNCIL THE ROAD TRAFFIC REGULATION ACT 1984 -

@leicslive

#### SECTION 14(1)

AS AMENDED BY THE ROAD TRAFFIC REGULATION (TEMPORARY RESTRICTIONS) ACT 1991

#### THE LEICESTER (AIKMAN AVENUE) (TEMPORARY) **TRAFFIC REGULATION ORDER 2018**

NOTICE IS HEREBY GIVEN that the Leicester City Council intends, not less than seven days from the date of this Notice, to make an Order under Section 14(1) of the Road Traffic Regulation Act 1984, the effect of which will be, for the following anticipated period of time to:-

Prohibit the movement of all vehicles in an eastbound direction on Aikman Avenue between its junctions with New Parks Way and New Parks Boulevard (east) from 12:00 am on Monday 29th October 2018 until 11:59 pm on Friday 16th November 2018

Diversion Route: Battersbee Road, Charnor Road, Dominion Road, (New Parks Way), Glenfield Road, Henley Road, Petworth Drive, Aikman Avenue.

This Order is considered necessary due to water mains renewal works taking place and to prevent the likelihood of danger to the public.

The Order will come into effect on the 29th October 2018 and will continue in force for up to 18 months, or until the works are completed, whichever is the earlier. Emergency access will be maintained at all times.

Any queries regarding the scheme should be made

to Hannah O'Brien (Amey) on telephone number 0770 275 9682.

Dated this 17th October 2018.

Andrew L Smith

Director of Planning, Development and Transportation Leicester City Council

影 Have your say on our our or property at the say on our our our or property at the say of the say of



do symmetry is bringing forward proposals for the Hinokley National Rall Freight Interchange (HNRFI) at junction 2 of the M69. The scheme is considered to be a Nationally Significant Intrastructure Project (NSIP) and Includes alterations to Junction 2 of the M69 to provide all-ways movement. A NSIP is a development proposal of a particular type and scale which is determined by the Government at a national level. A Development Consent Order is the statutory process for obtaining planning permission for NSIPs.

db symmetry is preparing an application for a Development Consent Order to construct the HNRFI on land to the northeast of Hinckley, south of Elmesthorpe between the Felixstowe to Nuneaton railway, west of the M69 in Blaby District.

The proposals include:

 Railway skifings and a rail port.
 A dedicated road access directly from junction 2 of the M69 together with the addition of a new northbound off-slip and a subbaund on slip. a southbound on-slip.

Up to 850,000 square metres of high-bay storage and

logistics buildings. Land for landscape and planting works, ecological mitigation, drainage balancing ponds and footpath, cycleway and bridleway connections.

db symmetry is hosting informal public exhibitions of these proposals at the following f these proposals at the following locations

City Hall, 115 Charles Street, Leicester LE1 1FZ Planning Act 2008

of no. 133 Leicester Road at Groby in the Borough of Hinckley and Bosworth.

If made, the Order would authorise the stopping up only to enable development as permitted by Hinckley and Bosworth Borough Council, under reference 15/00767/OUT.

Copies of the draft Order and relevant plan will be available for inspection during normal opening hours at Leicestershire County Council, County Hall, Glenfield, Leicestershire, LE3 8RJ in the 28 days commencing on 17 October 2018, and may be obtained, free of charge, from the address stated below (quoting NATTRAN/EM/ S247/3499).

Any person may object to the making of the proposed order by stating their reasons in writing to the Secretary of State at nationalcasework@dft.gov.uk or National Transport Casework Team, Tyneside House, Skinnerburn Road, Newcastle upon Tyne NE4 7AR, quoting the above reference. Objections should be received by midnight on 14 November 2018. Any person submitting any correspondence is advised that your personal data and correspondence will be passed to the applicant/agent to be considered. If you do not wish your personal data to be forwarded, please state your reasons when submitting your correspondence.

D Hoggins, Casework Manager

Search 1000s of jobs online nov 0333 321 2601 - jobs@trinitymicror.com Fish4jobs.co.uk near the operating centre(s) who believe that their use or enjoyment of that land would be affected, should make written representations to the Traffic Commissioner Dated this 16th day of October 2018 at Hill Crest House, 386

#### NELLI VAHU

NELLI VARU (Deceased) Through to the Trustee Act 1925 any persons having a claim against or an interest in the Estate of the abromencioned deceased, late of Aaron Court Care Home Rameey Way Leiester LES 153, who die on 110/092017, are required to send particulars thereof in writing to the undersigned Solicitors on or before 28/12/2018, after which date the Estate will be distributed having regard only to claims and interests of which they have heat SHAKESPERE MARTHERU The Colton Square Licester LET 104 126/1042 T541933

#### JOYCE MARJORIE SHARPE

JOYCE MARJORIE SHARPE (Decessed) Pursuant to the Trustee Act 1925 any persons having a claim againt or an interest in the Estate of the aborementioned decessed, late of Agburth. Manor Pand Oadby Lecesstanthine LE2 2LL (tometry of 6 New Parks Bouleward Leienster LE3 55Å), who died on 2011/2017, are required to send particulars thereof in writing to the undersigned Solicitors on or before 2012/2016, after which date the Estate will be distibuted having negation only to claims and niterests of which they have had notice. HEADLEYS SOLICITORS 15 Station Road Hinckey Leicestershire LE10 1AW 7541821 shire LE10 1AW

23 Overseal Road Leicester LE3 6LX, who died on 18/07/2018, are required to send particulars thereof in writing to the undersigned Solicitors on or before 21/12/2018, after which date the Estate will be distributed having regard only to claims and interests of which they have had notice. **DOWDING SOLICITORS** 35-37 Hinb Street

35-37 High Street Barrow upon Soar Loughborough Leicestershire LE12 8PY 7541380

FISH4JOBS

**BOOK ONLINE** 

and save time

Jessop Close, Hudson Close, Blackett Avenue, Sandhills Avenue, Thornborough Way, Martin Street, and Ma

Proposed introduction of no waiting Monday to Friday between 8 and 9am and between 2.30 and 4. 00 pm on parts of Chancel Road

plan, the A COPY of the proposed Order, the relevant to make Council's statement of reasons for proposing the Order and extract copies of the Order being amended Leiceste may be seen during normal opening hours at City Council, Customer Service Centre, 91 Gran by Street, Leicester, LE1 6FB or via the Leicester City Council website: www.leicester.gov.uk/trafficregulationorders

OBJECTIONS to the proposed Order should be sent by post to Traffic Management, Leicester City Council, City Hall, 115 Charles Street, Leicester, LE1 1FZ and mark ed for the attention of P Theorem attention of R Thomas

Any objections should state the grounds on which they are made and must be received by the of November 2018

Any queries regarding the scheme should be ma<sup>de to</sup> Mr R Thomas on (0116) 454 3720

Dated this 17th of October 2018 Andrew L Smith, Director of Planning, **Development & Transportation** Leicester City Council, City Hall, 115 Charles Street, Leicester LE1 1FZ

riday 26th October, 2pm-8pm Lane, Elmesthorpe, Leicester LE9 7SP Saturday 27th October, 10am-1pm - Elmesthorpe Village Hall, Wilkinson Lane, Elmesthorpe, Leicester LE9 7SP Monday 29th October, 3pm-8pm - Burbage Millennium Hall, Britanni Del Burbace, Minden LEN 0415 Fid, Burbage, Hinckley LE10 2HF Wednesday 31st October, 2pm-8pm - Sapcote Methodist Church, 39 Leicester Road, Sapcote, Leicester LE9 4JE Friday 2nd November, 1pm-7pm - Stoney Stanton Vilage Hall, New Road, Stoney Stanton, Leicestershire LE9 4LQ Wednesday 7th November, 2pm-8pm - The George Ward Centre, Church Lane, Barwell LE9 8DG Friday 3th November, 2pm-6pm - St Francis Community Centre Rd, Burbage, Hinckley LE10 2HF Friday 9th November, 12pm-6pm - St Francis Community Centre, Tudor Rd, Hinckley, Leicestershire, LE10 0EQ Saturday 10th November, 12pm-6pm - St Francis Community Centre, Tudor Rd, Hinckley, Leicestershire, LE10 0EQ

A second consultation exercise is expected to be undertaken during Spring 2019.

Members of the public are invited to attend the exhibition at any of these dat

More information on the project can be sourced from the following website http://www.hinckleynrfi.co.uk/

P.J. Frampton, Framptons Town Planning Ltd www.framptons-planning.com 17th October 2018

83

Leicester City Council





PRESS RELEASE

DATE: 9<sup>th</sup> October 2018

#### CONSULTATION DATE CONFIRMED FOR MAJOR INFRASTRUCTURE PROJECT IN HINCKLEY

db symmetry, an established logistics developer, has confirmed that it will launch its informal consultation for plans for a prospective Strategic Rail Freight Interchange on 22<sup>nd</sup> October 2018. Hinckley National Rail Freight Interchange (HNFRI) would deliver a multi-purpose cargo interchange and distribution facility, alongside new and improved rail and road connections, at junction 2 of the M69.

The proposals are aligned with the Government's aspirations within the Industrial Strategy, which sets out the actions needed to address productivity barriers across the Midlands, enabling more jobs, export more goods and services, and grow productivity. The proposal is considered to be aligned with the Midlands Connect Strategy and the draft Growth Plan for Leicester and would deliver a multi-million pound investment in provision of new transport infrastructure for the Midlands region.

The consultation runs from 22<sup>nd</sup> October until 7<sup>th</sup> December and is the first of two rounds of consultation, with formal consultation scheduled for Spring 2019.

A spokesperson from db symmetry said:

"We are committed to engaging with the local community about the plans. Residents are being invited to attend public exhibition events which have been planned across the local area. The purpose of these events is to provide local residents with an opportunity to hear more about the proposals, speak to members of the project team and provide their feedback."

The events are being held on the following dates:

- Friday 26th October, 2pm-8pm Elmesthorpe Village Hall, Wilkinson Lane, Elmesthorpe, Leicester LE9 7SP
- Saturday 27th October, 10am-1pm Elmesthorpe Village Hall, Wilkinson Lane, Elmesthorpe, Leicester LE9 7SP
- Monday 29th October, 3pm-8pm Burbage Millennium Hall, Britannia Road, Burbage, Hinckley LE10 2HF
- Wednesday 31st October, 2pm-8pm Sapcote Methodist Church, 39 Leicester Road, Sapcote, Leicester LE9 4JE

- Friday 2nd November, 1pm-7pm Stoney Stanton Village Hall, New Road, Stoney Stanton, Leicestershire, LE9 4LQ
- Wednesday 7th November, 2pm-8pm The George Ward Centre, Church Lane, Barwell LE9 8DG
- Friday 9th November, 12pm-6pm St Francis Community Centre, Tudor Road, Hinckley, Leicestershire, LE10 0EQ
- Saturday 10th November, 12pm-6pm St Francis Community Centre, Tudor Road, Hinckley, Leicestershire, LE10 0EQ

For those unable to attend one of the events, all materials from the exhibitions will be available on the project website - <u>www.hinckleynrfi.co.uk.</u>

For more information residents can contact db symmetry in the following ways:

- In writing to db symmetry c/o Lexington Communications, Third Floor, Queens House, Queen Street, Manchester M2 5HT;
- By telephoning the Community Information Line on 0844 556 3002 (weekdays, 9.00am 5.30pm); or
- By emailing the consultation team at <a href="https://www.hinckleynrfi@lexcomm.co.uk">https://www.hinckleynrfi@lexcomm.co.uk</a>

#### ~ ENDS ~

#### Notes to Editors

1) About db symmetry:

db symmetry is one of the leading independent privately owned commercial property development companies in the UK. With offices in Northamptonshire and Manchester, the company has extensive experience in delivering high quality logistics space and a strong record of bringing leading businesses to the areas in which the company operates. Organisations such as Cadbury, Aston Martin and Homebase operate from sites established by db symmetry across the country.

The company also has experience in delivering the infrastructure related to logistics development, having established a roster of sites on key motorway junctions and on key strategic highway networks in recent years.

- 2) NSIP developments are subject to a Development Consent Order (DCO), granted by the relevant Secretary of State. Developers intending to construct an NSIP initially have their proposals examined by a Government Planning Inspector, before a recommendation is given to the Minister who will approve or refuse the DCO.
- 3) In December 2013 the Leicester and Leicestershire Housing, Planning and Infrastructure Group (HPIG) commissioned MDS Transmodal and Savills to undertake a study examining the strategic distribution sector in Leicestershire. The Report identified the expected forecast demand with the likely land supply at rail served sites to 2030, assuming that all rail served

sites (SRFIs) which had been consented or submitted within the DCO process, together with smaller schemes are operational by 2036. The consultants identified a shortfall (high range) of 115 hectares.

 4) The government has concluded that there is a compelling need for an expanded network of SRFIs and that it is important that SRFIs are located near the business markets they will serve – major urban centres or groups of centres – and are linked to key supply chain routes.

For more information contact: Charlotte Leach, Lexington Communications

T: 0161 711 0295 E: <u>charlotte.leach@lexcomm.co.uk</u>